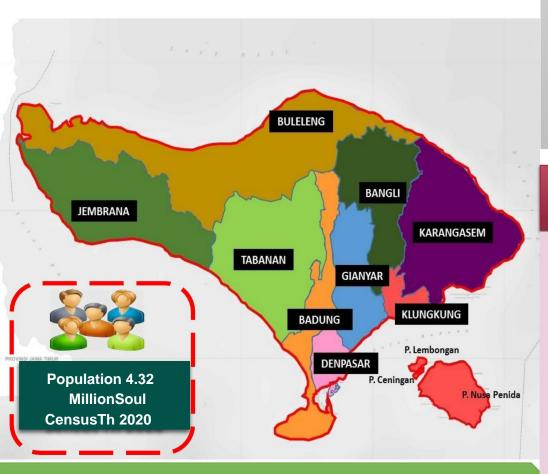




## **BALI PROFILE**



AREA OF THE ISLAND OF BALI

ÿ **5,587.95Km2** 

The Bali region is divided into 6 land areas (islands), namely Bali Island is the largest island, Nusa Penida Island, Island Nusa Ceningan, Island Nusa Lembongan, Serangan Island and Menjangan Island

#### **BALI PROVINCE**

ÿ Divided into 8 regencies & 1 city ÿ 57

sub-districts ÿ

636 villages and 80 sub-districts

ÿ Traditionally consisting

of: ÿ 1,493

traditional villages ÿ

3,625 traditional banjars


ÿ 1,598 Subak Sawah ÿ 1,232 Suba



## **ISU STRATEGIS**

KESENJANGAN: antar sektor dan antar wilayah

(Pandemi Covid-19 mengingatkan kita untuk segera menjawab isu ini)



**SEKTOR PRIMER** (PERTANIAN DALAM ARTI LUAS):

15,68%



SEKTOR SEKUNDER
(INDUSTRI KECIL & MENENGAH):

15,99%



SARBAGITA DAN LUAR SARBAGITA

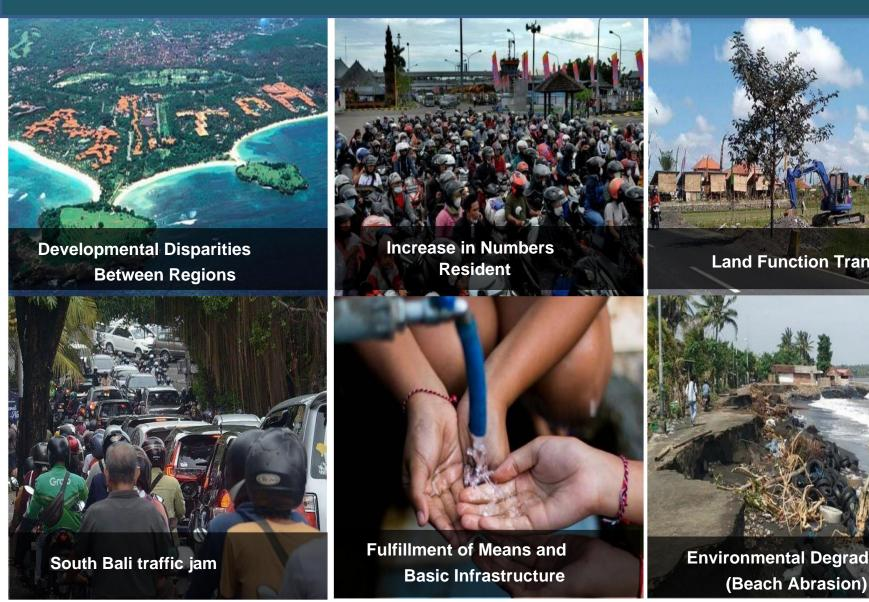


SEKTOR TERSIER PARIWISATA:

68,33%



#### REGIONAL PROBLEMS OF THE PROVINCE OF BALI







# **5 BIDANG PRIORITAS**PEMBANGUNAN BALI TAHUN 2023



Lima Bidang Prioritas tersebut didukung dengan pembangunan infrastruktur darat, laut, dan udara secara terintegrasi dan terkoneksi.



### **PRIORITAS PEMBANGUNAN TAHUN 2024**

Pertanian, Kelautan, IKM UMKM, dan Pariwisata

O2 Pendidikan, IPTEK, dan Kesehatan



Tenaga Kerja dan Kesejahteraan Sosial



Adat, Tradisi, Seni, dan Budaya



05 Lingkungan Hidup



06 Infrastruktur



Tata Kelola Pemerintahah dan Reformasi Birokrasi





#### RENCANA POLA RUANG

PERDA NO.02 TH.2023 ttg RTRWP BALI

## PROVINCE REGIONAL PLANNING, includes: -

Protected Areas; and

- Cultivation Areas.



#### Cultivation areas include: •

Production forest areas •

Agricultural areas •

Fisheries areas

Salt Area
 Mining and

Energy Area • Industrial Designation Area

• Tourism Areas •

Residential Areas •

Transportation Areas, and •

**Defense and Security Areas** 

Protected areas include: • Water

bodies; • Region

which provide area

protection of against

subordinates; •

Local protected areas; • Conservation area;

marine conservation

reserve areas; and • Mangrove ecosystem areas.



The Bali Province SPAM development plan is regulated in Bali Province Regional Regulation No. 2 of 2023 concerning Bali Province RTRW for 2023 – 2043.

The SPAM project in this case is included in the environmental and other infrastructure network system, which based on Article 28 paragraph (3) letter a, SPAM across districts/cities includes Denpasar City, Badung Regency, Gianyar Regency, Tabanan Regency, Karangasem Regency, Buleleng Regency, Jembrana Regency and Klungkung Regency.

Thus, the plan for implementing the Ayung Sarbagita SPAM by the Bali Province is in accordance with the RTRW of the Bali Province.



## KAWASAN STRATEGIS NASIONAL KAWASAN PERKOTAAN SARBAGITA



#### Dam Sidan

#### RENCANA TATA RUANG KSN KAWASAN PERKOTAAN SARBAGITA

Kawasan Perkotaan Denpasar-Badung-Gianyar-Tabanan (SARBAGITA) merupakan Kawasan Strategis Nasional (KSN) berdasarkan sudut kepentingan pertumbuhan ekonomi. Rencana Tata Ruang KSN Kawasan Perkotaan Sarbagita telah ditetapkan dalam Perpres No. 51 Tahun 2014 yang saat ini sedang dilakukan proses revisi.

Penataan ruang Kawasan Perkotaan Sarbagita bertujuan untuk mewujudkan Kawasan Perkotaan Sarbagita yang aman, nyaman, produktif, berdaya saing, dan berkelanjutan, sebagai pusat kegiatan ekonomi nasional berbasis kegiatan pariwisata bertaraf internasional, yang berjati diri budaya Bali berlandaskan Tri Hita Karana.

#### PERAN PERKOTAAN SARBAGITA

- Sebagai Gerbang Utama Pariwasata Skala
- ☐ Internasional di Pulau Bali
- Sebagai pusat perekonomian Pulau Bali
- Sebagai Pusat Kegiatan Nasional
- Sebagai Kawasan Strategis Nasional dari sudut kepentingan pertumbuhan ekonomi





Project Overview			
Project Description	Construction, operation and maintenance of a new drinking water supply system (water treatment installation, raw water intake and transmission pipes and other supporting facilities) at Sidan Dam with a capacity of 1,750 lt/s ("Project") with the Design-Build-Operate-Maintain-scheme Transfer		
Current Status	Completion of a feasibility study by the prospective proponent		
Implementing agencies	Regional Public Company (Perumda) Kertha Bali Saguna		
Strategic Relevance	National Strategic Project, Supporting the 2020-2024 National Medium Term Development Plan by providing piped drinking water for 10 Million Housing Connections		
Project Requirements	This project will supply clean drinking water to a population of 2,819,616 people in the Denpasar, Badung, Gianyar and Tabanan (SARBAGITA) areas thereby improving the health of the local population. The project will also help increase groundwater levels by reducing the need for groundwater for drinking purposes.		
Project Timeline	Project Stages	Date (tentative)	
	Expression of interest: Last date to submit EOI	2020	
	Launch of the tender process:	Q1 2024	
	Private sector partner designation:	Q3 2024	
	Financial Close	Q2 2025	
	Commencement of Operations:	Q2 2026	
	Concession Finish:	2051	
Qualification Criteria	TBA	-	

Project Financials		
Concession Time	25 years	
Payback Period	10 years	
Project IRR	12.17%	
Tariff Payment Mechanism	User Fees (Take or Pay)	
Financial Support	ТВА	




Financial Information of the Implementing Agency for the Last Three Years			
Income statement	Revenue source 1: Tariffs (User Fees)  EBITDA: [x]  Profit After Tax: [x]		
Balance Sheets	Total Assets: [x]; Long Term Debt: [x]-; Debt/Equity: [x] Current ratio: [x] Quick ratio: [x]		

Regional Demography			
Population	2,819,616 People		
Area (km2)	175,180 Ha		
Number of Connections	138,175 Household Customers		
Average Water Usage	21.25 m3/month		
Non-Revenue Water Rate (%)	38.76-43.9%		

Consumer Willingness to Pay		
Final Consumer Payment History	86-96%	
Average Rates	IDR 3,467/m3 - IDR 5,843/m3	
Rates per Capita		







## THANK YOU



